

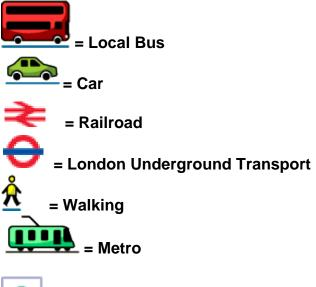
2022/23

Southern Counties East Football League

John Altken Groundhoppers

This is a Step 5 of the National League or Level 9 on the Pyramid League System to the Southern League Division One South West with Step 6 of the National League or Level 9 on the Pyramid League System are promoted to level five within their leagues or with leagues outside that are affiliated to the league

The symbols are:







John Aitken The Editor

- 2 Southern Counties East Premier Division (Level 9)
- 28 Southern Counties East Division One (Level 10)

Premier Division

This is Step 5 League leading to the Rymans Division One League South & West Step 9 Pyramid (Formerly Kent County League) or Southern League Division One

Bearsted

Ground: Otham Sports Club, Honey Lane, Otham, Maidstone, ME15 8RG

Telephone: 07860 360280

Founded: 1895 Nickname: Little Bears

Ground Capacity: 1,500 (200 Seated)

Driving to the Ground



From Junction 7 of the M20 follow signs to Bearsted, take second exit into New Cut Road, continue to T Junction (Asford Road) turn left and continue up to second traffic lights. Turn left into Willington Street and carry on to the crown of the road and turn left into Derinwood Road, carry on past parade of shops on left hand side and turn right into Church Road. Carry on until reaching the left hand turn of White Horse Lane. Ground entrance is on the righthand side past the new housing estate.



Public Transport & Walking









Train to Maidstone East Railway Station then walk out of the main entrance turn left then first right into Station Road then first left and then first right into to the Town Centre and then first right and walk down to the Royal Star Arcade on the High Street and it is stop M2 then take Arriva Kent & Surrey 12 Bus to Sutton Woods on Sutton Way and then take the Nu Venture 13 bus to opposite the White Horse on White Horse Lane and it is a one minute walk to the ground by turning left into Honey Lane and walking across the cricket pitch to the ground.

Admission

£8 for Adults, £5 for concessions Under 12's gets in free.

Programme

£2.00

Canterbury City

Ground - The WE Mannin Stadium, Woodstock Park, Broadoak Road, Sittingbourne ME9

8AG

Telephone: 01795 591900

Founded: 1947 Nickname: City

Ground Capacity: 2,000 (250 Seated)



Driving to the Ground



From the M2 exit at Junction 5, take A249 towards Sheerness, leave the A249 at the first junction that leads to the raised Key Street roundabout, and take the A2 to Sittingbourne. Head round the one-way system towards the town centre, turn right into Park Road, Park Road becomes Gore Court Road, Gore Court Road becomes Woodstock Road, Woodstock Road becomes Ruins Barn Road.

When the houses disappear approximately after 400 yards Ruins Barn Road, take next left signposted as Kent Science Park/Sittingbourne Research Centre into Broadoak Road and drive downhill past the Science Park on the right, continue uphill and take the left into the Woodstock Park car park.



Public Transport & Walking



Train to Sittingbourne Rail Station and then take the Chalkwell Garage & Coach Hire Bus 9 Stop F to Tunstall (Sittingbourne), Cromers Corner on Woodstock Street which is 22 minutes from the ground and when the houses disappear approximately after 800 yards down Ruins Barn Road, take next left signposted as Kent Science Park/Sittingbourne Research Centre into Broadoak Road and walk downhill past the Science Park on the right, continue uphill and take the left into the Woodstock Park or take a taxi from the station or for midweek games the 343 and 348 drop you outside the ground the last bus for the area is 18.00 and its taxi return.

Admission

£8 for Adults, £5 for concessions Under 12's gets in free.

Programmes

£1.00

Deal Town

Ground - The Charles Ground, St Leonard's Road, Deal, CT14 9AU

Telephone: 01304 375623

Founded: 1908

Nickname: The Hoops

Ground Capacity: 2,000 (150 Seated)



Driving to the Ground



Take the A2 to the Duke of York Roundabout and then first exit onto the A258 and then in Deal take a left for Ramsgate and Sandwich into Cromwell Road and follow the road left into Hamilton Road and then right following the sign for Ramsgate and third right into St Leonards Road then second right for the ground.

Public Transport & Walking



Train to Deal Railway Station from here it's a 17 minutes' walk to the ground walk out of the main entrance up to Queen Street where you take a right and from there walk up the road it changes to London Road to just past the Hospital take the left fork into St Leonards Road with the entrance to the ground 50 yards past Charles Street on the left.



Admission

£8 for Adults, £5 for concessions Under 12's gets in free.

Programmes

£1.00

Erith & Belvedere

Ground - Park View Road, Welling DA16 1SY

Telephone: 07890 927261

Founded: 1922

Nickname: The Deres

Ground Capacity: 4,000 (1,100 Seated)

Ground Guide

Park View Road is the home of Welling United FC Blue Square Conference Premier Division and Erith & Belvedere FC and Erith & Belvedere headquarters are now maintained, completely separate from those of Welling United.



Park View Road is one of those 'traditional' football grounds adjacent to the main high street, with a capacity of 4.000 with 1,070 seated around the ground. The High Street End and the opposite end behind the goals is open, with terracing, Erith's own new facilities adjacent to the main stand, replaced aging terracing that was partly covered by a rusting shelter supported by a fragile-looking arrangement of scaffolding poles.

Driving to the Ground



Go on to the M25 then over the Queen Elizabeth Bridge, leave the M25 at junction 1B, take the A225 exit to Dartford, at the next roundabout, take the 2nd exit and then at the next roundabout, take the 3rd exit onto the A2 ramp to London/ Bexleyheath then A2 towards London. Take Bexleyheath/ Sidcup, turn off (five miles along the A2).

Then take the A221/A210 exit toward Bexleyheath /Sidcup, at the roundabout, take the second exit onto Blendon Rd/A210 then at the next roundabout take the third exit onto Danson Underpass/A221 and go straight on at one roundabout past Danson House and park and then at lights take a left and the ground is 200 yards on the left just past the cricket ground and parking is in the local street

Public Transport & Walking







Train to Welling Railway Station. From the station, go down the slope to the road at the bottom. Turn left and go to the end of the road, turn left onto Bellegrove Road. This becomes Welling High Street and then Park View Road. The ground is on the right just after the Guy, Earl of Warwick pub; it is a 18 minutes' walk. If you wish to go by bus, Transport for London 89, 486 and B16 busses run past the ground from the station.

Admission

£8 for Adults, £5 for concessions Under 12's gets in free.

Programme

£2.00

Erith Town

Ground - Erith Stadium, Avenue Road, Erith, DA8 3AT

Telephone: 07951360797

Founded: 1959

Nickname: The dockers

Ground Capacity: 2,000 (800 Seated)

Driving to the Ground



At Junction 30 on the M25 take the sign for the A282 and at the roundabout take the first exit onto the A206 and at the next roundabout take the second exit and go straight on at the next two roundabouts and at the third take the second exit and straight on at the next two roundabouts then take the fourth exit at the next, then first exit at the next roundabout into Bexley Road, then first left into Victoria Road, at the bottom of the road do a left and right and down the bottom is the stadium with a large car park.



Public Transport and Walking



Train to Erith Railway Station walk down to the roundabout take a right, then first left into Victoria Road, at the bottom of the road do a left and right and down the bottom is the stadium with a large car park.



Admission

£8 for Adults, £5 for concessions Under 12's gets in free. Under 12 Free

Programme

£2.00

Fisher

Ground - St Pauls Sports Ground Salter Road Rotherhithe London SE16 5EF

Telephone – 0207 2748707

Founded: 1908 (Fisher Athletic FC)

Nickname: The Fish

Ground Capacity: 1,500 (200 Seated)

Driving to the Ground



Take Junction 4 of the M11and join the A406 and at the Newham roundabout take the third exit one the A13 and follow the signs for the A1261 and then follow the road right and the sign for tower bridge and continue to Limehouse Railway Station and take a left and follow it of the next roundabout which is third exit onto Salter Way and the ground is on the left



Public Transport and Walking



The stadium is roughly 10 minutes' walk from Rotherhithe Station and the 381 and C10 buses both stop adjacent to the stadium.

It's 15 minutes' walk from Canada Water Station take a left go past the bus stop down Swan Road and then continue on the path which take you to Salter Road and then turn right and the ground will be on the left or you can walk from Nelson Dock Pier which is 15 minutes' walk away, served by River Bus 4 from Canary Wharf. You should climb the stairs and then take a right at the Hilton Hotel cross the road and then take the path through the gardens this will take you on to Salter Road turn right and the ground is on the right



Admission

£8 for Adults, £5 for concessions Under 12's gets in free.

Programme

£2.00

Glebe

Ground: Foxbury Avenue, Perry Street, Chislehurst, London BR7 6SD

Telephone: 07903 274178

Founded: 1995 Nickname: The G

Ground Capacity: 1,200 (120 Seated)

Driving to the Ground



Take the M25 to Junction 3 and at the roundabout take the fifth exit and merge onto the A20, then exit for the A222 and at the roundabout take the first exit onto the A222 and the ground is on the right then follow the lane to the ground.



Public Transport & Walking







Train to Bromley South Railway Station and walk over to the High Street and take the Transport for London Bus 269 bus and take it to Ashfield Lane and then take a left into Foxbury Avenue and the ground is on the right beside the cricket ground.



Admission

Adults £6 Under 16's £2 Under 12 Free

Programme

£2.00

Hollands & Blair

Ground - Star Meadow Sports Club Darland Avenue Gillingham ME7 3AN

Telephone: 01634 573839

Founded: 1970 Nickname: Blair

Ground Capacity: 2,000 (150 Seated)

Driving to the Ground



Take the M2 and at Junction 4 from the north take the first exit and from the south take the third exit at the roundabout into Hoath Way straight through two roundabouts and at the third take the first exit and take a right at the Star Inn Pub and the ground is 20 yards on the left with a small car park

Public Transport & Walking







Train to Gillingham Railway Station take a left out of the station walk a few minutes down Balmoral Road and at the lights take a right and walk up then walk up Gillingham Road up to Livingstone Circus and take the Arriva in Kent and Surrey 116 bus to Leyton Street Darland then walk back and take first right into Darland Avenue the entrance to the ground is 50 yards on the right just walk up the lane the ground is in front of you.



If coming from the South then use Rainham Railway Station walk straight down Station Road and then right and at the Cricketers take the Arriva 116 Bus to the Star Inn walk back and take right into Darland Avenue and the ground is on the left.

Admission

£8 for Adults, £5 for concessions Under 12's gets in free.

Programme

£1.00

Holmesdale

Ground - Oakley Road Ground, 68 Oakley Road, Bromley, BR2 8HQ

Telephone: 07912 870840

Founded: 1956

Nickname: The Dalers

Ground Capacity: 1,500 (100 Seated)



Driving to the Ground



Take the M25 and at Junction 4 from the north take the first exit and from the south take the third exit at the roundabout onto the A21 and straight on at the next two roundabouts then take the left fork for Biggin Hill A232 and at the Shell Garage crossroads take a right and the ground is on the left and go up the lane with a small car park

Public Transport & Walking







Train to Bromley South Railway Station and then walk out to the bus stop Z and take the London Transport bus 320 going to Biggin Hill to The Limes on Oakley Road walk back then cross the road and walk up the track to the ground which is on the left.



Admission

£8 for Adults, £5 for concessions Under 12's gets in free.

Programme

£2.00

K Sports

Ground - Cobdown Sports & Social Club Station Road Alyesbury ME20 6AU

Telephone: 01622 234295 or 07713 482646 **Founded**: 1919 (Aylesford Paper Mills FC)

Nickname: Paperboys

Ground Capacity: 2,000 (150 Seated)

Driving to the Ground




From the North take junction 3 on the M2 and use the left-hand lanes and join the A229 then use the third exit and then first exit at the next two roundabouts on to the A229, then take the

exit for Eccles and continue on to Rochester Road and follow the road left take the first exit at the mini roundabout and then right into Station Road.

From the south take the exit on the A229 for Ashford and M20 and at the roundabout take the first exit onto Forstal Way and at the allotments on the left take a left into Station Road.

From Station Road down past Aylesford Railway Station and across the M20 and the ground will be on the right.



Public Transport & Walking







Train to Maidstone East Railway Station then go out of the main entrance turn right on to Station Road at the end turn right onto Ween Street then take the fifth right into High Street and across from the town hall and from Stand B take the Arriva Kent & Surrey 71 Bus to Ditton corner walk back cross the road and take a left into Station Road and the ground is on the left after about 70 yards.



Train to Aylesbury Railway Station and walk out and turn right and the ground is on the right after about 600 yards.

Admission

£8 for Adults, £5 for concessions Under 12's gets in free.

Programme

£1.00

Kennington

Ground - The Homelands, Ashford Road, Kingsnorth, Ashford TN26 1NJ

Telephone: 01233 611838

Founded: 1885 Nickname: Ton

Ground Capacity: 3,200 (500 Seated)



Driving to the Ground



Take the M25 then onto the M20 till Junction 10 and at the roundabout take the fourth exit onto the A2070 then take the second exit at the Orbital roundabout and then take the first exit at the next roundabout then go straight on at Tesco roundabout and after about a mile you will see the entrance to the ground on your left and there is plenty parking beside the ground.

Public Transport & Walking







Train to Ashford International Railway Station walk out to Stop R and take the Stagecoach in East Kent 11 or 11A Bus to Smithfields Crossroads on Ashford Road and walk straight on and take the sign for the Homelands golf course on the left and the ground is on the left after 50 yards

Admission

Adults £6 £8 for Adults, £5 for concessions Under 12's gets in free.

Lordswood

Ground - The Bill Bishop Stadium, Martyn Grove, North Dane Way, Chatham ME5 8YE

Telephone: 01634 669138

Founded: 1968 Nickname: Lords

Ground Capacity: 800 (125 Seated)



Driving to the Ground



From Junction 3 of M2 motorway and at the roundabout take the first exit from the north and from the south take the third exit and then take a right onto the A2045 to Tesco and then follow the signs for Lordswood Leisure Centre by taking a right, on arrival at the ground use the left hand car park.

Public Transport & Walking







Train to Chatham Town Railway Station and walk over to the Waterfront Bus Station and then Arriva in Kent and Surrey 166 bus to Kestrel Shopping Centre then walk up Ambermarle Road take a left at the end of the road and then cross over the road and take the first right this will take you up to Lordswood Cricket Pavilion walk round the back of this and take a right down the path beside the cricket ground and the football ground is on the right.

Admission

£8 for Adults, £5 for concessions Under 12's gets in free.

Programme

£2.00

Phoenix Sports

Ground - Phoenix Sports Ground Mayplace Road East, Bexleyheath, DA7 6JT

Telephone 01322 526159

Founded: 1935 Nickname: Sports

Ground Capacity: 2,000 (200 Seated)



Driving to the Ground



From the North and the South take the M25 and from North take the left slip road for the Bluewater Shopping Centre Swanscombe A282 and at the first roundabout take the first exit then second at the next from the South take the first exit at the roundabout onto the A206.

Go straight on at the next two roundabouts and at the third roundabout take the second exit then go straight on at the next two roundabouts and at the third roundabout take the second exit into Perry Road and at Bakers Field (Croydon sports Centre) take a right into Mayplace Road East and go straight on at the roundabout and the ground is on the right after 50 yards.



Groundhoppers

Public Transport & Walking







Train to Barnehurst Railway Station walk down the station approach and at the main road walk straight on at Northall Road and walk down Beverley Road take a slight right at the bend and walk into Westfield Road at the bottom turn right into Manor Road at the bottom turn left into Mayplace Road the Sports ground is on the left walk up the lane to the ground

Admission

Adults £8 OAP's/Students £5 Under 16's £2 Under 12 Free

Programme

£2.00

Punjab Town

Ground: Elite Venue Dunkirk Close, Gravesend DA12 5ND

Telephone: 01474 323817

Founded: Nickname:

Ground Capacity:



Driving to the Ground



From the south Take the M2 and take the exit for Gravesend and at the first roundabout take the third exit and second at the next and from the north at the roundabout take the first exit onto Valley Drive and after around half a mile, take the left towards Whitehill Lane. Take the immediate left down Christian Fields Avenue, and Dunkirk Close is on the left, where the pitch is located. Car Park, and dressing rooms are adjacent to the pitch



Public Transport/Walking







Train Gravesend Railway Station then walk over to Carrick Road Stop C and then take the Arriva in Kent 490 bus to Livingstone Road cross the road walk back and takea right into

Livingstone Road, then third left into Mungo Park Road, then take a right at the church hall then first left into Dunkirk Close and then go through the gate and the ground is on the left.

Admission

£8 for Adults, £5 for concessions Under 12's gets in free.

Rusthall

Ground - Jockey Farm Nellington Road Royal Tunbridge Wells TN4 8SH

Telephone: 07976 386527

Founded: 1899 Nickname: Rustics

Ground Capacity: 1,200 (100 Seated

Driving to the Ground



Take the A21 from the north third exit at eh first roundabout first exit at the next and from the south take the second exit at the roundabout and join the A264 then take a right for Rusthall, continue up Rusthall High Street and take a right into Nellington Road where the road bends sharp to the left and the sign for Rusthall Lodge, follow the lane for another 500 yards and the ground will be signposted on your right.



Steve the groundhopper

Public Transport & Walking







Train to Royal Tunbridge Wells Railway Station then walk over to Stop U on Mount Pleasant Road and take the Arriva Kent and Surrey 281 Bus to Southwood Road and it is a six minutes' walk to the ground just take a right into Nellington Road go past the medical centre and the entrance to the ground is on the right after 100 yards just past the new houses walk up the lane and the ground is on the left

Admission

£8 for Adults, £5 for concessions Under 12's gets in free.

Programme

£1.00

Stansfeld

Ground: Foxbury Avenue, Perry Street, Chislehurst, London BR7 6SD

Telephone:

Founded: 1897 (Stansfeld Oxford & Bermondsey Club Football Club)

Nickname: OBC

Ground Capacity: 1,200 (200 Seated)

Driving to the Ground



Take the M25 to Junction 3 and at the roundabout take the fifth exit and merge onto the A20, then exit for the A222 and at the roundabout take the first exit onto the A222 and the ground is on the right then follow the lane to the ground.



Public Transport & Walking







Train to Bromley South Railway Station and walk over to the High Street and take the Transport for London Bus 269 bus and take it to Ashfield Lane and then take a left into Foxbury Avenue and the ground is on the right beside the cricket ground.



Admission

£8 for Adults, £5 for concessions Under 12's gets in free.

Programme

£2.00

Sutton Athletic

Ground - London Hire Stadium Lower Road Hextable BR8 7RZ

Telephone: 07778 053433

Founded: 1898 Nickname: The A

Ground Capacity: 2,000 (150 Seated)

Driving to the Ground



Take junction 3 from the M25 and from the north take the fourth exit and from the south take the first exit onto the B2173 then go straight on at the first round and then third roundabout into Swanley Lane and straight on at the next and at St peters church go straight at the first mini roundabout and then second at the second mini roundabout into Lower Road and the ground is on the right after about 800 yards.



Public Transport & Walking







Train to Swanley Railway Station then walk up the Station Approach and take a first right then first left into Azalea Drive then take the Arriva Kent and Surrey 477 Bus to Maude Road and Dartford Top Road then take a right walk down Mabel Road and take the path to Fens Road then do a left and right into Midfield Avenue and then turn left at the bottom into Lower Road and the ground is on the left after 400 yards

Admission

£8 for Adults, £5 for concessions Under 12's gets in free.

Programme

£1.00

Tunbridge Wells

Ground - Culverden Stadium, Culverden Down, Tunbridge Wells, TN4 9SG

Telephone: 07966 123 337

Founded: 1886 Nickname: Wells

Ground Capacity: 3,750 (200 Seated)

Driving to the Ground



At Junction 5 of the M25 take the A21 link and then take the exit for A26 Tunbridge Wells and merge onto the A26 and in Tunbridge Wells at the Shuffle House Inn take a right into v Culverden Down and after Bennets School the entrance to the ground is on the right after the sharp left bend and there is small parking area.



Public Transport & Walking



Train to Tunbridge Wells Railway Station walk out of the station and do a left right into Mount Pleasant Road follow this road all the way to the end where it joins with the A26 at Grosvenor House take a slight right and past Richer sounds and Sevenoaks HIFI then walk on past St John's church walk down to St John's Yard and just past Betfred turn left into Culverden Down walk up the road and when it takes a sweeping large bend there is a sign on the right for the ground follow the path up to the ground.



Admission

£8 for Adults, £5 for concessions Under 12's gets in free.

Programme

£2.00

Welling Town

Ground - The Sports Ground Maidstone Road, Chatham, Kent ME4 6LR

Telephone: 07891 431735

Founded: 2014 Nickname: Boots

Ground Capacity: 5,000 (500 Seated)



Driving to the Ground



From the North exit the M25 at Junction 2 and take the A2 and go onto the M2 and leave at junction 3, and follow directions for Chatham & Town Centre. You will then pass a Homebase on the left-hand side, continue straight over the roundabout and then there is a split in the road, where you bear right for Chatham this is Maidstone Road, follow this, continuing straight through the traffic lights at crossroads and you will see a petrol station on the left with Bournville Avenue is opposite the petrol station on the right; ground entrance is 50 yards on the left.



If you are coming South take the M25 take Junction 5 onto the M26 then merge onto the M20 then exit at junction 6 and head on the A129 towards Chatham and then as north once you pass over the M2. Parking is free at the ground and the surrounding roads.

Public Transport & Walking



Train to Chatham Railway Station. Turn right on leaving the station turn right onto Maidstone Road continues up Maidstone Road till you pass a cemetery on the left the ground is next left.

Admission

£8 for Adults, £5 for concessions Under 12's gets in free.

Whitstable Town

Ground - Belmont Ground', Belmont Road, Whitstable, Kent CT5 1QP

Telephone: 01227 266012

Founded: 1886

Nickname: The Oystermen

Ground Capacity: 3,000 (250 Seated)

Driving to the Ground



From the M25 at Junction2 head down the A2 onto the M2 and continue to the end of the motorway and stay on the road as it becomes the A299/Thanet Way. Continue on the A299 for approx 6 miles (passing Seasalter Marshes on your left), before taking the Whitstable turn off A2990.

Continue until you reach the Long Reach roundabout then go straight ahead at this roundabout, and then take the first exit at the second roundabout where you will find Tesco, then go down Millstrood Hill and after passing the cemetery on your right, turn left into Grimshill Road. The entrance to the Belmont Ground is on the right, 300 yards along Grimshill Road and street parking is the best option around Belmont Road.



Sam

Public Transport & Walking



Train to Whitstable Railway Station and come out of the main booking hall entrance and walk down Old Bridge Road and follow it round to the end then cross the road do a turn left/Right into Grimshill Road. The entrance to the Belmont Ground is on the right. 300 yards along Grimshill Road up a lane on the right.

Admission

£8 for Adults, £5 for concessions Under 12's gets in free.

Programmes

£2.00

Division One

Level 6 Football Association with Promotion to Premier Division Level 5

AFC Whyteleafe

Ground - Church Road Stadium, 15 Church Road, Whyteleafe CR3 0AR

Telephone: 01883340680

Founded: 2021 Nickname: Leafe

Ground Capacity: 2,500 (200 Seated)



Driving to the Ground



From the east take the fourth exit at the roundabout and from the west take the first exit from the M25 at Junction 6 and join the A22 and take the third exit at the roundabout and take a left at Whyteleafe South Railway Station into Salmon Lane and the first right into Church Road with the ground on the right with a large car park

Public Transport/Walking



From the South take the train to Whyteleafe South railway station the turn right then right into Salmon Lane and then first right and the ground is on the right after 200 yards

From the North take either Whyteleafe of Upper Wallingham and come out onto Whyteleafe Hill and just before St Luke's church take a left into Church Lane and the ground is on the left

Admission

£8 for Adults, £4 for concessions Under 12's gets in free.

Bermondsey Town

Ground - St Pauls Sports Ground Salter Road Rotherhithe London SE16 5EF

Telephone – 0207 2748707

Founded: 2013 Nickname: Town

Ground Capacity: 1,500 (200 Seated)

Driving to the Ground



Take Junction 4 of the M11and join the A406 and at the Newham roundabout take the third exit one the A13 and follow the signs for the A1261 and then follow the road right and the sign for tower bridge and continue to Limehouse Railway Station and take a left and follow it of the next roundabout which is third exit onto Salter Way and the ground is on the left



Public Transport and Walking



The stadium is roughly 10 minutes' walk from Rotherhithe Station and the 381 and C10 buses both stop adjacent to the stadium.

It's 15 minutes' walk from Canada Water Station take a left go past the bus stop down Swan Road and then continue on the path which take you to Salter Road and then turn right and the ground will be on the left or you can walk from Nelson Dock Pier which is 15 minutes' walk away, served by River Bus 4 from Canary Wharf. You should climb the stairs and then take a right at the Hilton Hotel cross the road and then take the path through the gardens this will take you on to Salter Road turn right and the ground is on the right



Admission

£8 for Adults, £4 for concessions Under 12's gets in free.

Bridon Ropes

Ground - Meridian Sports & Social Club Ltd Charlton Park Lane London SE7 8QS

Telephone: 07795 966110

Founded: 1935 (Bridon Rope Works FC)

Nickname: Ropes

Ground Capacity: 1,500 (150 Seated)

Driving to the Ground



Taking the A2 at Shooters Hill exit take the sign for the A207 and from the North take the first exit and from the south third exit onto the A207 and Shooters Hill then take a left into Charlton Park Lane and at the mini roundabout take the second exit and the ground is on the right.

Public Transport/Walking



Train to Charlton Railway Station then come out of the main entrance and turn left at the end of the lane and first right onto Charlton Road walk down to the Village Cross then cross the road and saving yourself a long walk cut across the park across the football pitches and cricket ground and you come out on to Charlton Park Lane cross the road to the ground.









If you are come from the north take the DLR to Woolwich Arsenal Stop then walk a few yards to Stop J and take the Transport for London Bus 488 to Cementery Lane walk down to the school and take a left and at the bottom turn right and the ground is on the left

Admission

£8 for Adults, £4 for concessions Under 12's gets in free.

Programme

£2.00

Croydon

Ground - Croydon Sports Arena, Albert Road, South Norwood, Surrey SE25 4QL

Telephone - 01276 65392

Founded: 1953 Nickname: Trams

Ground Capacity: 8,000 (500 Seated)



Driving to the Ground



Take the M25 to junction 4 and from the north take the second exit at the roundabout and first from the south and join the A21 and go straight on at the next three roundabouts and Chapter One pub take the left fork and join the A23 and go straight on at the next roundabout and then second exit at he next onto Shirley Road and straight on at the mini roundabout, at Ashburton Park take a right, then first left in to Addiscombe Road at the end of the road take a right and then first right into Grassmere Road and at the end turn left into Albert Road and second left for ground and parking.



Public Transport & Walking



Train to Elmers End Railway Station, then walk over to the tram stop and take the tram to Croydon Arena Station it's a five minutes' walk to the ground just walk up the path to the arena.

Admission

£8 for Adults, £4 for concessions Under 12's gets in free.

Programmes

£1.00

Faversham Strike Force

Ground - Rochester Sports Ground, Rede Court Road, Strood, ME2 3TU

Telephone: 07794778872

Founded: 1999 (Faversham Harlequins FC)

Nickname: SF

Ground Capacity: 2,000 (200 Seated)



Driving to the Ground



From the M2 at the junction A2/M2 from London stay on A2 signed Strood/Rochester. follow till the traffic lights, take left fork, ground on left-hand side opposite the garage.

If coming from the south on the M2 from coast take A228 Strood Rochester. follow till miniroundabout, on right hand side railway bridge. carry straight on into Northgate road, at end turn left, follow road through first set of lights at second set keep to right hand an take turning into rede court road ground on your left hand side opposite garage.

Public Transport & Walking







Train to Rochester Railway Station walk up the lane then turn right and at the Y Junction turn left past the Star Inn and take the bus from Stop K (opposite Rochester College) take the Arriva in Kent 700 bus to Earls Estate on Stangate Road and the ground it is a 4 minutes' walk on the left just as you enter Reid Court of Watling Street take a left and walk up the lane to the ground.

Admission

£8 for Adults, £4 for concessions Under 12's gets in free.

FC Elmstead

Ground - London Hire Stadium Lower Road Hextable BR8 7RZ

Telephone: 07778 053433

Founded: 1958

Nickname: The Cocks

Ground Capacity: 2,000 (150 Seated)

Driving to the Ground



Take junction 3 from the M25 and from the north take the fourth exit and from the south take the first exit onto the B2173 then go straight on at the first round and then third roundabout into Swanley Lane and straight on at the next and at St peters church go straight at the first mini roundabout and then second at the second mini roundabout into Lower Road and the ground is on the right after about 800 yards.



Public Transport & Walking







Train to Swanley Railway Station then walk up the Station Approach and take a first right then first left into Azalea Drive then take the Arriva Kent and Surrey 477 Bus to Maude Road and Dartford Top Road then take a right walk down Mabel Road and take the path to Fens Road then do a left and right into Midfield Avenue and then turn left at the bottom into Lower Road and the ground is on the left after 400 yards

Admission

Adults £6 OAP's/Students £3 Under 16's £2 Under 12 Free

Programme

£2.00

Forest Park Hill

Ground - Ladywell Arena, Silvermere Road, London SE6 4QX

Telephone: 07774 294236

Founded: 1992 Nickname: Hill

Ground Capacity: 2,000 (100 Seated)



Driving to the Ground



Take the A2 and take the exit for Catford and Shooters Hill A205 from the north take a right at end of the slip road and from the south take a left lane and turn left onto the A205, at the first roundabout take the third exit and at the next roundabout go straight on, take the first right after Morrisons into Laleham Road, at the end take a left into Davenport Road, at the coop crossroads take a right, at the shell garage take a left into Albercore Crescent and park at the university Hospital car park and then take the path to the ground.



Public Transport & Walking



Train to Catford Railway Station or Catford Bridge Railway Station then turn right and at the end of the walk turn left down Doggett Road and at the bottom of the road turn right and the entrance is on the left after 20 yards

Admission

Adults £6 Under 16's £2 Under 12 Free

Programme

£2.00

Greenways

Ground - Cobdown Sports & Social Club Station Road Alyesbury ME20 6AU

Telephone: 07889 313935

Founded: 1965 Nickname: Greens

Ground Capacity: 2,000 (150 Seated)

Driving to the Ground



From the North take junction 3 on the M2 and use the left-hand lanes and join the A229 then use the third exit and then first exit at the next two roundabouts on to the A229, then take the exit for Eccles and continue on to Rochester Road and follow the road left take the first exit at the mini roundabout and then right into Station Road.

From the south take the exit on the A229 for Ashford and M20 and at the roundabout take the first exit onto Forstal Way and at the allotments on the left take a left into Station Road.

From Station Road down past Aylesford Railway Station and across the M20 and the ground will be on the right.



Public Transport & Walking



Train to Maidstone East Railway Station then go out of the main entrance turn right on to Station Road at the end turn right onto Ween Street then take the fifth right into High Street and across from the town hall and from Stand B take the Arriva Kent & Surrey 71 Bus to Ditton corner walk back cross the road and take a left into Station Road and the ground is on the left after about 70 yards.



Train to Aylesbury Railway Station and walk out and turn right and the ground is on the right after about 600 yards.

Admission

Adults £6 OAP's/Students £4 Under 16's £2 Under 12 Free

Programme

£2.00

Kent Football United

Ground - Glenworth Sports Club, Cranford Road, Dartford DA1 1JB

Telephone – 07860 654558

Founded: 1999 (Dartford Town FC)

Nickname: United

Ground Capacity: 1,200 (100 Seated)

Driving to the Ground



Take the M25 from the North to Junction 4 and take the fourth exit and second exit at the roundabout onto the A2 and take the first exit at the next roundabout and go straight on at the next and at the crossroads take a right into Lowfield Street and second right into Cranford Road and then first left for the ground



Public Transport & Walking



Train to Dartford Railway Station then walk up the path to Hythe Street and go down to the crossroads and walk straight on and at the bottom turn left into Spittal Street and passing Lloyds TSB branch take the first left into Lowther Street and follow the road down till you see the fosters pub sign there take a left walk down the path and the ground is in front of you.



Admission

Adults £6 OAP & Under 16's £2 Under 12 Free

Programme

£2.00

Larkfield and New Hythe Wanderers

Ground: The Taray Group Community Stadium, 251a New Hythe Lane, Larkfield, ME20

6PU

Telephone: 07920 051833

Founded: 1961

Nickname: Wanderers


Ground Capacity: 1,200 (50 Seated)



Driving to the Ground



Take Junction 4 on the M20 and from the south take the third exit and from the north take the first exit onto Castle Way and at the crossroads take a right for Larkfield and Hythe and at the roundabout take the third exit and straight on at the next roundabout and then take a right for the sports club in New Hythe Lane and the ground is at the end of the road on the right.



Public Transport & Walking



Train to New Hythe Railway Station then take a left into New Hythe Lane and go past three roundabouts and The Bricklayers Arms and then take a right for the sports club in New Hythe Lane and the ground is at the end of the road on the right.

Admission

Adults £6
OAP's/Students & Under 16's £2
Under 12 Free

Lewisham Borough

Ground - Ladywell Arena, Silvermere Road, Catford, London SE6 4QX

Telephone: 07983 729505

Founded: 2003 Nickname: Boro

Ground Capacity: 2,000 (100 Seated)

Driving to the Ground



Take the A2 and take the exit for Catford and Shooters Hill A205 from the north take a right at end of the slip road and from the south take a left lane and turn left onto the A205, at the first roundabout take the third exit and at the next roundabout go straight on, take the first right after Morrisons into Laleham Road, at the end take a left into Davenport Road, at the coop

crossroads take a right, at the shell garage take a left into Albercore Crescent and park at the university Hospital car park and then take the path to the ground.



Public Transport & Walking



Train to Catford Railway Station or Catford Bridge Railway Station then turn right and at the end of the walk turn left down Doggett Road and at the bottom of the road turn right and the entrance is on the left after 20 yards.



Admission

Adults £6 OAP's/Students & Under 16's £2 Under 12 Free

Programme

£2.00

Lydd Town

Ground - The Lindsey Field Dengemarsh Road Lydd TN29 9JH

Telephone: 01797 321904

Founded: 1885 Nickname: Lydders

Ground Capacity: 1,200 (72 Seated)



Driving to the Ground



From the North take Junction 10 and at the roundabout take the third exit and at the next roundabout take the second exit and from the South take junction 9 and at the roundabout take the first exit and then first exit at the next roundabout.

From both routes join the A2070 and go straight on at the next roundabout and then take the exit for Hamstreet and take the second exit at the roundabout, straight on and then first exit at the next two roundabouts to take you on the A259 and then take a right for Lydd Airport onto the B2075 to Lydd, over Railway Bridge then left fork to roundabout, take second exit into Robin Hood Lane, then straight on at sharp right bend with the ground 100 yards on left.

Public Transport & Walking







Train to Ashford International Railway Station and come out of the main entrance and from Stop R take the Stagecoach South East 11 Bus to Tourney Road Lydd then turn right and the ground is on the left after 5 minutes



Admission

Adults £6
OAP's/Students & under 16's £2
Under 12 Free

Programme

£2.00

Meridian Valley Park

Ground - Meridian Sports & Social Club Charlton Park Lane Charlton London SE7 8QS

Telephone: 01322 551681

Founded: 1965 Nickname: Parkies

Ground Capacity: 1,500 (100 Seated)

Driving to the Ground



Taking the A2 at Shooters Hill exit take the sign for the A207 and from the North take the first exit and from the south third exit onto the A207 and Shooters Hill then take a left into Charlton Park Lane and at the mini roundabout take the second exit and the ground is on the right.



Public Transport & Walking



Train to Charlton Railway Station then come out of the main entrance and turn left at the end of the lane and first right onto Charlton Road walk down to the Village Cross then cross the road and saving yourself a long walk cut across the park across the football pitches and cricket ground and you come out on to Charlton Park Lane cross the road to the ground.









If you are come from the north take the DLR to Woolwich Arsenal Stop then walk a few yards to Stop J and take the Transport for London Bus 488 to Cemetery Lane walk down to the school and take a left and at the bottom turn right and the ground is on the left

Admission

Adults £6 OAP's/Students & under 16's £2 Under 12 Free

Programme

£1.00

Rochester United

Ground - Rochester Sports Ground, Rede Court Road, Strood, ME2 3TU

Telephone: 07902 600146

Founded: 1982 Nickname: United

Ground Capacity: 2,000 (200 Seated)



Driving to the Ground



From the M2 at the junction A2/M2 from London stay on A2 signed Strood/Rochester. follow till the traffic lights, take left fork, ground on left-hand side opposite the garage.

If coming from the south on the M2 from coast take A228 Strood Rochester. follow till miniroundabout, on right hand side railway bridge. carry straight on into Northgate road, at end turn left, follow road through first set of lights at second set keep to right hand an take turning into rede court road ground on your left hand side opposite garage.



Parnell

Public Transport/Walking







Train to Rochester Railway Station walk up the lane then turn right and at the Y Junction turn left past the Star Inn and take the bus from Stop K (opposite Rochester College) take the Arriva in Kent 700 bus to Earls Estate on Stangate Road and the ground it is a 4 minutes' walk on the left just as you enter Rede Court of Watling Street take a left and walk up the lane to the ground.

Admission

Adults £8 OAP's/Students £5 Under 16's £2 Under 12 Free

Programme

£2.00

Snodland Town

Ground - Potyns Field Paddlesworth Road Snodland ME6 5DL

Telephone: 01634 241946

Founded: 1948 (Snodland FC merged with Snodland Nomads 2012)

Nickname: Town

Ground Capacity: 2,000 (100 Seated)



Driving to the Ground



Take the M20 to Junction 4 first exit from the North and third exit from the south on to the A228 towards Rochester, at the first roundabout take the second exit, then first left into Hollow Lane, at the 'T' junction, left & then first right into St Benedict's Road, at the 'T' junction then take a left into Paddlesworth Road and the ground Snodland Community Centre is on the left.



Steve B

Public Transport & Walking







Although there is a train station in Snodland it is better getting the train to Haling Railway Station and outside the station take the Nu-Venture 151 bus for Kings Hill which stops outside the ground just turn left and walk through the gates.

Admission

£8 for Adults, £4 for concessions Under 12's gets in free.

Programme

£2.00

Sporting Club Thamesmead

Ground - Bayliss Avenue Bexley, London SE28 8NJ

Telephone - 020 8311 4211

Founded: 1900 (Royal Arsenal Sports Club FC)

Nickname: Sport

Ground Capacity: 1,000 (150 Seated)



Driving to the Ground



From the M25 then exit the motorway immediately before Junction 1A (if going north) or after (south) the toll onto the A206 Bod Dunn Way. Then continue along this road, through Erith and Slade Green over a number of roundabouts it soon becomes Eastern Way (A2016). When you reach Thamesmead take the first junction (Signposted A2041) and take the third exit at the roundabout onto Carlyle Road. Then take the third exit at the roundabout into Crossway. Bayliss Avenue is a few hundred yards down this road on the righthand side with the ground at the end of the road



Public Transport & Walking



Take the train to Abbey Railway Station and from the train station, go to bus stop C and take the Transport for London B29 bus to Harrow Manor Way and get a Transport for London Bus 299 or 472 and get off at Lister Road and its two minutes' walk to the ground

Admission

£8 for Adults, £4 for concessions Under 12's gets in free.

Staplehurst Monarchs

Ground - Jubilee Sports Ground Headcorn Road Staplehurst, TN12 0DS

Telephone: 01580 892292

Founded: 1893 Nickname: Mons

Ground Capacity: 1,000 (75 Seated)

Driving to the Ground



Take the M20 to Junction 8 and at the roundabout third exit from the North and first exit from the south and then first exit at the next roundabout onto the A20, straight on at the first roundabout and second exit at the next one onto the B2163 and at eh Plough Inn take a left onto Maidstone Road, then down the road take a right for Staplehurst onto New Barn Road and the ground is on the right just before you enter Staplehurst.



Public Transport & Walking







Train to Staplehurst Railway Station then out of the main entrance to the top of the approach then turn right and walk down to the crossroads and then turn left into Headcorn Road and the ground is 400 yards on the left.

Admission

£8 for Adults, £4 for concessions Under 12's gets in free.

Programme

£2.00

Tooting Bec

Ground - Imperial Fields, Bishopford Road, Morden SM4 6BF

Telephone – 0208 6483248

Founded – 2004

Capacity: 4,000 (610 Seated)
Team Nickname: The Bec

Driving to the Ground



From the M25 exit at Junction 8 at Reigate Hill and coming anti clockwise take the third exit and from anti clockwise take the first exit at the roundabout and then follow the sign posts then take the A217 and follow dual carriageway all the way, going straight on at every exit until you reach the Rosehill roundabout there take the third exit which is Bishopford Road. Go do the road and a Texaco garage is situated opposite the main entrance to the stadium



Public Transport & Walking











 \rightarrow 5 mins

Train to **Wimbledon Railway Station** then walk over to the Tram link to **Mitcham Station** with Imperial Fields a 5 mins walk you turn left on the road bridge station exit and keep walking up Bishopford Road the ground is on the left.

Admission

£8 for Adults,

£5 for concessions

£1 for children

Programmes

£2.00